

ORIGINAL 06 JULY 2022

STAGE 1-2 ARCHAEOLOGICAL ASSESSMENT

75 Woolwich Street East, Elora, Part of Lot 16, Concession 11, Township of Centre Wellington (Geographic Township of Nichol), Wellington County (AMICK File #2021-609/MHSTCI File #P058-2168-2022)

SUBMITTED TO:

Ontario Ministry of Heritage, Sport, Tourism and Culture Industries (MHSTCI)

SUBMITTED BY:

AMICK Consultants Limited

Southwestern District Office 237 Sanders Street East Exeter, ON NOM 1S1 Phone: (519) 432-4435 Email: mcornies@amick.ca www.amick.ca

LICENSEE:

Michael B. Henry CD BA FRAI (P058)

PIF Number: P058-2168-2022

CORPORATE PROJECT NUMBER: 2021-609

06 JULY 2022

TABLE OF CONTENTS

1.0	PROJECT CONTEXT	3
2.0	FIELD WORK METHODS AND WEATHER CONDITIONS	9
3.0	RECORD OF FINDS	10
	Analysis and Conclusions	
5.0	RECOMMENDATIONS	14
6.0	ADVICE ON COMPLIANCE WITH LEGISLATION	14
	ORKS CITED	
	PS	
	AGES	

PROJECT PERSONNEL

AMICK CONSULTANTS LIMITED PARTNERS

Michael Henry (MHSTCI Professional Archaeologist Licence #P058) Marilyn Cornies (MHSTCI Professional Archaeologist Licence #P038)

AMICK CONSULTANTS LIMITED BUSINESS MANAGER

Melissa Maclean BBA email mmaclean@amick.ca

PROJECT COORDINATOR

Marilyn Cornies (MHSTCI Professional Archaeologist Licence #P038)

PROJECT LICENSEE ARCHAEOLOGIST

Michael Henry (MHSTCI Professional Archaeologist Licence #P058)

PROJECT FIELD DIRECTOR

Michael Henry (MHSTCI Professional Archaeologist Licence #P058)

PROJECT FIELD ASSISTANTS

Marilyn Cornies (MHSTCI Professional Archaeologist Licence #P038)

PROJECT REPORT PREPARATION & GRAPHICS

Alysia Gillham

PROJECT PHOTOGRAPHY

Michael Henry (MHSTCI Professional Archaeologist Licence #P058)

EXECUTIVE SUMMARY

This report describes the results of the 2022 Stage 1-2 Archaeological Property Assessment of 75 Woolwich Street East, Elora, Part of Lot 16, Concession 11, Township of Centre Wellington (Geographic Township of Nichol), Wellington County, conducted by AMICK Consultants Limited. This assessment was undertaken as a requirement under the Planning Act (RSO 1990) and was conducted under Professional Archaeologist License #P058 issued to Michael Henry by the Minister of Heritage, Sport, Tourism and Culture Industries (MHSTCI) for the Province of Ontario. All work was conducted in conformity with Ontario Ministry of Tourism and Culture (MTC) Standards and Guidelines for Consultant Archaeologists (MTC 2011) and the Ontario Heritage Act (RSO 1990a).

The entirety of the study area is approximately 11.9 hectares (ha) in area and includes within it mostly ploughable lands. The study area is bounded on the north by Irvine Street, on the east and south by existing residential development and on the west by Woolwich Street East. AMICK Consultants Limited was engaged by the proponent to undertake a Stage 1-2 Archaeological Property Assessment of lands potentially affected by the proposed undertaking and was granted permission to carry out archaeological fieldwork. Following the criteria outlined by MHSTCI (2011) for determining archaeological potential, portions of the study area were determined as having archaeological potential for Pre-contact and Postcontact archaeological resources. Consequently, this report is being prepared in advance of the planning process for this property.

The entirety of the study area was subject to property inspection and photographic documentation concurrently with the Stage 2 Property Assessment which consisted of high intensity pedestrian survey at an interval of 5 metres between individual transects on 8 June 2022. All records, documentation, field notes, photographs, and artifacts (as applicable) related to the conduct and findings of these investigations are held at the Lakelands District corporate offices of AMICK Consultants Limited until such time that they can be transferred to an agency or institution approved by the MHSTCI on behalf of the government and citizens of Ontario.

As a result of the Stage 2 Property Assessment of the study area, no archaeological resources were encountered. Consequently, the following recommendations are made:

- 1. No further archaeological assessment of the study area is warranted.
- 2. The Provincial interest in archaeological resources with respect to the proposed undertaking has been addressed.
- 3. The proposed undertaking is clear of any archaeological concern.

PIF#: P058-2168-2022

PIF#: P058-2168-2022 06 July 2022

1.0 PROJECT CONTEXT

1.1 DEVELOPMENT CONTEXT

This report describes the results of the 2022 Stage 1-2 Archaeological Property Assessment of 75 Woolwich Street East, Elora, Part of Lot 16, Concession 11, Township of Centre Wellington (Geographic Township of Nichol), Wellington County, conducted by AMICK Consultants Limited. This assessment was undertaken as a requirement under the Planning Act (RSO 1990) and was conducted under Professional Archaeologist License #P058 issued to Michael Henry by the Minister of Heritage, Sport, Tourism and Culture Industries (MHSTCI) for the Province of Ontario. All work was conducted in conformity with Ontario Ministry of Tourism and Culture (MTC) Standards and Guidelines for Consultant Archaeologists (MTC 2011) and the Ontario Heritage Act (RSO 1990a).

The entirety of the study area is approximately 11.9 hectares (ha) in area and includes within it mostly ploughable lands. The study area is bounded on the north by Irvine Street, on the east and south by existing residential development and on the west by Woolwich Street East. AMICK Consultants Limited was engaged by the proponent to undertake a Stage 1-2 Archaeological Property Assessment of lands potentially affected by the proposed undertaking and was granted permission to carry out archaeological fieldwork. Following the criteria outlined by MHSTCI (2011) for determining archaeological potential, portions of the study area were determined as having archaeological potential for Pre-contact and Postcontact archaeological resources. Consequently, this report is being prepared in advance of the planning process for this property.

The entirety of the study area was subject to property inspection and photographic documentation concurrently with the Stage 2 Property Assessment which consisted of high intensity pedestrian survey at an interval of 5 metres between individual transects on 8 June 2022. All records, documentation, field notes, photographs, and artifacts (as applicable) related to the conduct and findings of these investigations are held at the Lakelands District corporate offices of AMICK Consultants Limited until such time that they can be transferred to an agency or institution approved by the MHSTCI on behalf of the government and citizens of Ontario.

The specifics of the proposed development of the study area was not provided at the time of report writing. A preliminary plan of the proposed development has been submitted together with this report to MHSTCI for review and reproduced within this report as Map 4.

1.2 HISTORICAL CONTEXT

1.2.1 Pre-Contact Land-Use Outline

Table 1 illustrates the chronological development of cultures within southern Ontario prior to the arrival of European cultures to the area at the beginning of the 17th century. This general cultural outline is based on archaeological data and represents a synthesis and summary of research over a long period of time. It is necessarily generalizing and is not necessarily

representative of the point of view of all researchers or stakeholders. It is offered here as a rough guideline and as a very broad outline to illustrate the relationships of broad cultural groups and time periods.

TABLE 1	PRE-CONTACT CULTUI	RAL CHRONOLOGY FOI	SOUTHERN ONTARIO

Years ago	Period	Southern Ontario
250	Terminal Woodland	Ontario and St. Lawrence Iroquois Cultures
1000	Initial Woodland	Princess Point, Saugeen, Point Peninsula, and Meadowood
2000		Cultures
3000		
4000	Archaic	Laurentian Culture
5000		
6000		
7000		
8000	Palaeo-Indian	Plano and Clovis Cultures
9000		
10000		
11000		
		(Wright 1972)

What follows is an outline of Aboriginal occupation in the area during the Pre-Contact Era from the earliest known period, about 9000 B.C. up to approximately 1650 AD.

1.2.1.1 PALEO-INDIAN PERIOD (APPROXIMATELY 9000-7500 B.C.)

North of Lake Ontario, evidence suggests that early occupation began around 9000 B.C. People probably began to move into this area as the glaciers retreated and glacial lake levels began to recede. The early occupation of the area probably occurred in conjunction with environmental conditions that would be comparable to modern Sub-Arctic conditions. Due to the great antiquity of these sites, and the relatively small populations likely involved, evidence of these early inhabitants is sparse and generally limited to tools produced from stone or to by-products of the manufacture of these implements.

1.2.1.2 ARCHAIC PERIOD (APPROXIMATELY 8000-1000 B.C.)

By about 8000 B.C. the gradual transition from a post glacial tundra-like environment to an essentially modern environment was largely complete. Prior to European clearance of the landscape for timber and cultivation, the area was characterized by forest. The Archaic Period is the longest and the most apparently stable of the cultural periods identified through archaeology. The Archaic Period is divided into the Early, Middle and Late Sub-Periods, each represented by specific styles in projectile point manufacture. Many more sites of this period are found throughout Ontario, than of the Palaeo-Indian Period. This is probably a reflection of two factors: the longer period of time reflected in these sites, and a greater population density. The greater population was likely the result of a more diversified subsistence strategy carried out in an environment offering a greater variety of abundant resources (Smith 2002:58-59).

PIF#: P058-2168-2022

Current interpretations suggest that the Archaic Period populations followed a seasonal cycle of resource exploitation. Although similar in concept to the practices speculated for the big game hunters of the Palaeo-Indian Period, the Archaic populations utilized a much broader range of resources, particularly with respect to plants. It is suggested that in the spring and early summer, bands would gather at the mouths of rivers and at rapids to take advantage of fish spawning runs. Later in the summer and into the fall season, smaller groups would move to areas of wetlands to harvest nuts and wild rice. During the winter, they would break into yet smaller groups probably based on the nuclear family and perhaps some additional relatives to move into the interior for hunting. The result of such practices would be to create a distribution of sites across much of the landscape (Smith 2002: 59-60).

The material culture of this period is much more extensive than that of the Palaeo-Indians. Stylistic changes between Sub-Periods and cultural groups are apparent, although the overall quality in production of chipped lithic tools seems to decline. This period sees the introduction of ground stone technology in the form of celts (axes and adzes), manos and metates for grinding nuts and fibres, and decorative items like gorgets, pendants, birdstones, and bannerstones. Bone tools are also evident from this time period. Their presence may be a result of better preservation from these more recent sites rather than a lack of such items in earlier occupations. In addition, copper and exotic chert types appear during the period and are indicative of extensive trading (Smith 2002: 58-59).

1.2.1.3 WOODLAND PERIOD (APPROXIMATELY 1000 B.C.-1650 A.D.)

The primary difference in archaeological assemblages that differentiates the beginning of the Woodland Period from the Archaic Period is the introduction of ceramics to Ontario populations. This division is probably not a reflection of any substantive cultural changes, as the earliest sites of this period seem to be in all other respects a continuation of the Archaic mode of life with ceramics added as a novel technology. The seasonally based system of resource exploitation and associated population mobility persists for at least 1500 years into the Woodland Period (Smith 2002: 61-62).

The Early Woodland Sub-Period dates from about 1000-400 B.C. Many of the artifacts from this time are similar to the late Archaic and suggest a direct cultural continuity between these two temporal divisions. The introduction of pottery represents and entirely new technology that was probably acquired through contact with more southerly populations from which it likely originates (Smith 2002:62).

The Middle Woodland Sub-Period dates from about 400 B.C.-800 A.D. Within the region including the study area, a complex emerged at this time termed "Point Peninsula." Point Peninsula pottery reflects a greater sophistication in pottery manufacture compared with the earlier industry. The paste and temper of the new pottery is finer and new decorative techniques such as dentate and pseudo-scallop stamping appear. There is a noted Hopewellian influence in southern Ontario populations at this time. Hopewell influences from south of the Great Lakes include a widespread trade in exotic materials and the presence of distinct Hopewell style artifacts such as platform pipes, copper or silver panpipe

PIF#: P058-2168-2022

covers and shark's teeth. The populations of the Middle Woodland participated in a trade network that extended well beyond the Great Lakes Region.

The Late Woodland Sub-Period dates from about 500-1650 A.D. The Late Woodland includes four separate phases: Princess Point, Early Ontario Iroquoian, Middle Ontario Iroquoian and Late Ontario Iroquoian.

The Princess Point phase dates to approximately 500-1000 A.D. Pottery of this phase is distinguished from earlier technology in that it is produced by the paddle method instead of coil and the decoration is characterized by the cord wrapped stick technique. Ceramic smoking pipes appear at this time in noticeable quantities. Princess Point sites cluster along major stream valleys and wetland areas. Maize cultivation is introduced by these people to Ontario. These people were not fully committed to horticulture and seemed to be experimenting with maize production. They generally adhere to the seasonal pattern of occupation practiced by earlier occupations, perhaps staying at certain locales repeatedly and for a larger portion of each year (Smith 2002: 65-66).

The Early Ontario Iroquoian stage dates to approximately 950-1050 A.D. This stage marks the beginning of a cultural development that led to the historically documented Ontario Iroquoian groups that were first contacted by Europeans during the early 1600s (Petun, Neutral, and Huron). At this stage formal semi-sedentary villages emerge. The Early stage of this cultural development is divided into two cultural groups in southern Ontario. The areas occupied by each being roughly divided by the Niagara Escarpment. To the west were located the Glen Meyer populations, and to the east were situated the Pickering people (Smith 2002: 67).

The Middle Ontario Iroquoian stage dates to approximately 1300-1400 A.D. This stage is divided into two sub-stages. The first is the Uren sub-stage lasting from approximately 1300-1350 A.D. The second of the two sub-stages is known as the Middleport sub-stage lasting from roughly 1350-1400 A.D. Villages tend to be larger throughout this stage than formerly (Smith 2002: 67).

The Late Ontario Iroquoian stage dates to approximately 1400-1650 A.D. During this time the cultural divisions identified by early European explorers are under development and the geographic distribution of these groups within southern Ontario begins to be defined.

1.2.2 POST-CONTACT LAND USE OUTLINE

In 1837 by Act of Parliament the new District of Wellington was formed and a courthouse and jail in the town of Guelph were authorized. The district was named after England's Duke of Wellington and initially included the counties of Wellington, Waterloo, Grey and parts of Dufferin (Wikipedia 2017).

By January 1854, Wellington County became an individual entity. At the time, it included the Townships and Towns of Amaranth, Arthur, Eramosa, Erin, Guelph, Guelph (Town), Garafraxa, Maryborough, Nichol, Peel, Pilkington, and Puslinch. Other municipalities were

PIF#: P058-2168-2022

added between 1857 and 1881. Guelph separated in 1879 and was incorporated as a City; it lost representation on the County Council. Orangeville and Garafraxa East were annexed by Dufferin County (Wikipedia 2017).

From the Smith's Canadian Gazetteer (1846):

"A Township in the Wellington District; is bounded on the north-east by the townships of Eramosa and Garafraxa; on the north-west by Peel; on the southwest by Woolwich; and on the south-east by Guelph. In Nichol 20,482 acres are taken up, 5,392 of which are under cultivation. This is a long narrow township, it is well settled, and contains excellent land, the greater part of which is rolling, and timbered with hard wood. The Grand River runs across the north of the township, on which are situated the villages of Fergus and Elora; and a short distance west from the latter village is a Scotch settlement, called "Irvine Settlement." There are two grist and four saw-mills in the township. Population in 1842, 1,019, who are principally from Scotland. Ratable property in the township, £16,479."

Map 2 is a facsimile segment from <u>Historical County Map of Wellington County</u> (Leslie & Wheelock, 1861). Map 2 illustrates the location of the study area and environs as of 1861.

The study area is shown to belong to Keith John; no structures are shown to be within the study area. However, the study area is located in close proximity to the developed area of Salem.

Map 3 is a facsimile segment of the Township of Toronto map reproduced from <u>The Illustrated Historical Atlas of the County of Wellington</u> (Walker & Miles 1877). Map 3 illustrates the location of the study area and environs as of 1877. The study area is shown to belong to Keith John; no structures are shown to be within the study area. However, the study area is located in close proximity to the developed area of Salem.

A plan of the study area is included within this report as Map 4. Current conditions encountered during the Stage 1-2 Property Assessment are illustrated in Maps 5 & 6.

1.2.3 SUMMARY OF HISTORICAL CONTEXT

The brief overview of readily available documentary evidence indicates that the study area is situated within an area that was close to historic transportation routes and in an area well populated during the nineteenth century and therefore has potential for sites relating to early Post-contact settlement in the region. Background research indicates the property has potential for significant archaeological resources of Native origins based on proximity to a natural source of potable water in the past.

1.3 ARCHAEOLOGICAL CONTEXT

PIF#: P058-2168-2022

The study area is located near Salem and is bounded on the north by Irvine Street, on the east and south by existing residential development and on the west by Woolwich Street East.

The total study area is comprised of ploughable lands.

1.3.1 Physiographic Region

The study area is situated within the Guelph Drumlin Field physiographic

1.3.2 SURFACE WATER

There are no water sources located within the study area. The study area is located approximately 260m south of Irvine Creek.

1.3.4 REGISTERED ARCHAEOLOGICAL SITES

The Archaeological Sites Database administered by the MHSTCI indicates that there are no (0) previously documented sites within 1 kilometre of the study area. However, it must be noted that this assumes the accuracy of information compiled from numerous researchers using different methodologies over many years. AMICK Consultants Limited assumes no responsibility for the accuracy of site descriptions, interpretations such as cultural affiliation, or location information derived from the Archaeological Sites Database administered by MHSTCI. In addition, it must also be noted that a lack of formerly documented sites does not indicate that there are no sites present as the documentation of any archaeological site is contingent upon prior research having been conducted within the study area.

1.3.5 Previous Archaeological Assessments

On the basis of information supplied by MHSTCI, no archaeological assessments have been conducted within 50 metres of the study area. AMICK Consultants Limited assumes no responsibility for the accuracy of previous assessments, interpretations such as cultural affiliation, or location information derived from the Archaeological Sites Database administered by MHSTCI. In addition, it must also be noted that the lack of formerly documented previous assessments does not indicate that no assessments have been conducted.

1.3.5.1 Previous Regional Archaeological Potential Modelling

The study area is situated within an area that has not been subject to an archaeological master plan or similar regional overview. However, the City of Guelph has enacted a Cultural Heritage Action Plan (CHAP) that seeks to identify cultural heritage landscapes within the city to prioritize conservation and promote incentives for cultural heritage resources (City of Guelph, 2020c). The CHAP provides no references to the archaeological resources of the city.

PIF#: P058-2168-2022

1.3.6 HISTORIC PLAQUES

There are no relevant plaques associated with the study area, which would suggest an activity or occupation within, or near, the study area that may indicate potential for associated archaeological resources of significant CHVI.

1.3.7 SUMMARY OF ARCHAEOLOGICAL CONTEXT

The total study area is comprised of ploughable lands. The study area does not contain any areas of steep slope.

No previously registered archaeological sites have been documented within 1km of the study area.

The study area is situated in area for which there is no archaeological master plan. There are no relevant plaques associated with the study area.

The study area has potential for archaeological resources of Native origins based on proximity to a source of potable water that was also used as a means of waterborne trade and communication. Background research also suggests potential for archaeological resources of Post-contact origins based on proximity to a historic roadway, and proximity to areas of documented historic settlement.

2.0 FIELD WORK METHODS AND WEATHER CONDITIONS

2.1 Introduction

A property inspection was carried out in compliance with <u>Standards and Guidelines for Consultant Archaeologists</u> (MTC 2011) to document the existing conditions of the study area to facilitate the Stage 2 Property Assessment. All areas of the study area were visually inspected and select features were photographed as a representative sample of each area defined within Maps 5 and 6. Observations made of conditions within the study area at the time of the inspection were used to inform the requirement for Stage 2 Property Assessment for portions of the study area as well as to aid in the determination of appropriate Stage 2 Property Assessment strategies. The locations from which photographs were taken and the directions toward which the camera was aimed for each photograph are illustrated in Maps 5 & 6 of this report.

The Stage 2 Assessment of the study area was carried out on 9 June 2022 and consisted of high intensity pedestrian survey at an interval of 5 metres between individual transects which was conducted in compliance with the <u>Standards and Guidelines for Consultant Archaeologists</u>, section 2.1.1: Pedestrian Survey (MTC 2011). Weather conditions were appropriate for the necessary fieldwork required to complete the Stage 2 Property Assessment and to create the documentation appropriate to this study.

PIF#: P058-2168-2022

2.2 PEDESTRIAN SURVEY

Approximately 11.9 ha of the study area was subjected to pedestrian survey at 5m transect intervals. All actively or recently cultivated agricultural land within the study area was recently ploughed deep enough to provide total topsoil exposure but not deeper than previous ploughing and was weathered by a heavy rainfall. In addition, approximately 95% of the ploughed field surface was exposed and visible per Section 2.1.1, Standards 1-6 (MTC 2011). All work was photo-documented.

Through the course of the pedestrian survey, no archaeological resources were encountered.

3.0 RECORD OF FINDS

3.1 Introduction

As a result of the Stage 1-2 Assessment of the study area, no archaeological resources of any description were encountered.

The documentation produced during the field investigation conducted in support of this report includes: one sketch map, one page of photo log, one page of field notes, and 29 digital photographs.

4.0 Analysis and Conclusions

4.1 STAGE 1 ANALYSIS AND CONCLUSIONS

4.1.1 CHARACTERISTICS INDICATING ARCHAEOLOGICAL POTENTIAL

Section 1.3.1 of the <u>Standards and Guidelines for Consultant Archaeologists</u> specifies the property characteristics that indicate archaeological potential (MTC 2011). Factors that indicate archaeological potential are features of the local landscape and environment that may have attracted people to either occupy the land or to conduct activities within the study area. One or more of these characteristics found to apply to a study area would necessitate a Stage 2 Property Assessment to determine if archaeological resources are present. These characteristics include:

- 1) Within 300m of Previously Identified Archaeological Sites
- 2) Within 300m of Primary Water Sources (e.g., lakes, rivers, streams, and creeks)
- 3) Within 300m of Secondary Water Sources (e.g., intermittent streams and creeks, springs, marshes, and swamps)
- 4) Within 300 m of Features Indicating Past Water Sources (e.g., glacial lake shorelines indicated by the presence of raised sand or gravel beach ridges, relic river or stream

PIF#: P058-2168-2022

PIF#: P058-2168-2022 06 July 2022

channels indicated by clear dip or swale in the topography, shorelines of drained lakes or marshes, and cobble beaches)

- 5) Within 300m of an Accessible or Inaccessible Shoreline (e.g., high bluffs, swamp, or marsh fields by the edge of a lake, sandbars stretching into marsh)
- 6) Elevated Topography (e.g., eskers, drumlins, large knolls, and plateaux)
- 7) Pockets of Well-drained Sandy Soil, especially near areas of heavy soil or rocky ground.
- 8) Distinctive Land Formations that might have been special or spiritual places, such as waterfalls, rock outcrops, caverns, mounds, and promontories and their bases. There may be physical indicators of their use, such as burials, structures, offerings, rock paintings or carvings.
- 9) Resource Areas, including:
 - food or medicinal plants (e.g., migratory routes, spawning areas, and prairie)
 - scarce raw materials (e.g., quartz, copper, ochre or outcrops of chert)
 - resources of importance to early Post-contact industry (e.g., logging, prospecting, and mining)
- 10) Within 300m of Areas of Early Post-contact Settlement, including:
 - military or pioneer settlement (e.g., pioneer homesteads, isolated cabins, and farmstead complexes)
 - early wharf or dock complexes, pioneer churches and early cemeteries
- 11) Within 100m of Early Historical Transportation Routes (e.g., trails, passes, roads, railways, portage routes)
- 12) Heritage Property A property listed on a municipal register or designated under the Ontario Heritage Act or is a federal, provincial, or municipal historic landmark or site.
- 13) Documented Historical or Archaeological Sites property that local histories or informants have identified with possible archaeological sites, historical events, activities, or occupations. These are properties which have not necessarily been formally recognized or for which there is additional evidence identifying possible archaeological resources associated with historic properties in addition to the rationale for formal recognition.

The study area is situated 260 metres south of Irvine Creek which is a primary water source and a navigable waterway. The study area is situated within 100m of an early settlement road that appears on the historic atlas maps of 1861 and 1877. This historic road corresponds to the road presently known as Woolwich Street E which is directly adjacent to the study area on its western edge.

4.1.2 CHARACTERISTICS INDICATING REMOVAL OF ARCHAEOLOGICAL POTENTIAL

Section 1.3.2 of the <u>Standards and Guidelines for Consultant Archaeologists</u> specifies the property characteristics which indicate no archaeological potential or for which archaeological potential has been removed (MTC 2011). These characteristics include:

- 1) Quarrying
- 2) Major Landscaping Involving Grading Below Topsoil
- 3) Building Footprints
- 4) Sewage and Infrastructure Development

The study area does not contain any areas where archaeological potential has been removed.

4.1.3 SUMMARY OF ARCHAEOLOGICAL POTENTIAL

Table 2 below summarizes the evaluation criteria of the Ministry of Heritage, Sport, Tourism and Culture Industries (MHSTCI) together with the results of the Stage 1 Background Study for the proposed undertaking. Based on the criteria, the property is deemed to have archaeological potential on the basis of proximity to water, proximity to historic settlement structures, and the location of early historic settlement roads adjacent to the study area.

PIF#: P058-2168-2022

TABLE 2 EVALUATION OF ARCHAEOLOGICAL POTENTIAL

FEA	FEATURE OF ARCHAEOLOGICAL POTENTIAL			N/A	COMMENT		
		YES	NO	,	If Yes, potential		
1	Known archaeological sites within 300m		N		determined		
PHY	PHYSICAL FEATURES						
2	Is there water on or near the property?	Υ			If Yes, what kind of water?		
	Primary water source within 300 m. (lakeshore,				If Yes, potential		
2a	river, large creek, etc.)	Υ			determined		
	Secondary water source within 300 m. (stream,				If Yes, potential		
2b	spring, marsh, swamp, etc.)		N		determined		
	Past water source within 300 m. (beach ridge,				If Yes, potential		
2c	river bed, relic creek, etc.)		N		determined		
	Accessible or Inaccessible shoreline within 300 m.				If Yes, potential		
2d	(high bluffs, marsh, swamp, sand bar, etc.)		N		determined		
	Elevated topography (knolls, drumlins, eskers,				If Yes, and Yes for any of 4-		
3	plateaus, etc.)		N		9, potential determined		
					If Yes and Yes for any of 3,		
4	Pockets of sandy soil in a clay or rocky area		N		5-9, potential determined		
					If Yes and Yes for any of 3-		
	Distinctive land formations (mounds, caverns,				4, 6-9, potential		
5	waterfalls, peninsulas, etc.)		N		determined		
HIS	TORIC/PREHISTORIC USE FEATURES	1	1	ı			
	Associated with food or scarce resource harvest				If Yes, and Yes for any of 3-		
	areas (traditional fishing locations,				5, 7-9, potential		
6	agricultural/berry extraction areas, etc.)		N		determined.		
					If Yes, and Yes for any of 3-		
_	Fords Poot and the state of the				6, 8-9, potential		
7	Early Post-contact settlement area within 300 m.	Υ			determined		
	Historic Transportation route within 100 m.				If Yes, and Yes for any 3-7		
8	(historic road, trail, portage, rail corridors, etc.)	Υ			or 9, potential determined		
	Contains property designated and/or listed under						
	the Ontario Heritage Act (municipal heritage				If Yes and, Yes to any of 3-		
9	committee, municipal register, etc.)		N		8, potential determined		
APP	LICATION-SPECIFIC INFORMATION		T	ı			
	Local knowledge (local heritage organizations,				If Yes, potential		
10	Pre-contact, etc.)		N		determined		
	Recent disturbance not including agricultural						
	cultivation (post-1960-confirmed extensive and				If Yes, no potential or low		
	intensive including industrial sites, aggregate				potential in affected part		
11	areas, etc.)		N		(s) of the study area.		

If YES to any of 1, 2a-c, or 10 Archaeological Potential is confirmed

If YES to 2 or more of 3-9, Archaeological Potential is confirmed

If **YES** to 11 or No to 1-10 Low Archaeological Potential is **confirmed** for at least a portion of the study area.

PIF#: P058-2168-2022

4.2 STAGE 2 ANALYSIS AND CONCLUSIONS

No archaeological sites or resources were found during the Stage 2 survey of the study area.

In accordance with the definitions contained within the Standards and Guidelines for Consultant Archaeologists (MTC 2011), it has been concluded that no archaeological sites or resources were found during the Stage 2 survey of the study area.

5.0 **RECOMMENDATIONS**

5.1 STAGE 1-2 RECOMMENDATIONS

As a result of the Stage 2 Property Assessment of the study area, no archaeological resources were encountered. Consequently, the following recommendations are made:

- 4. No further archaeological assessment of the study area is warranted;
- 5. The Provincial interest in archaeological resources with respect to the proposed undertaking has been addressed;
- 6. The proposed undertaking is clear of any archaeological concern.

6.0 ADVICE ON COMPLIANCE WITH LEGISLATION

While not part of the archaeological record, this report must include the following standard advisory statements for the benefit of the proponent and the approval authority in the land use planning and development process:

- a. This report is submitted to the Minister of Tourism and Culture as a condition of licensing in accordance with Part VI of the Ontario Heritage Act, R.S.O. 1990, c. 0.18. The report is reviewed to ensure that it complies with the standards and guidelines issued by the Minister, and that the archaeological fieldwork and report recommendations ensure the conservation, protection and preservation of the cultural heritage of Ontario. When all matters relating to archaeological sites within the project area of a development proposal have been addressed to the satisfaction of the Ministry of Tourism and Culture, a letter will be issued by the ministry stating that there are no further concerns with regard to alterations to archaeological sites by the proposed development.
- b. It is an offence under Sections 48 and 69 of the Ontario Heritage Act for any party other than a licensed archaeologist to make any alteration to a known archaeological site or to remove any artifact or other physical evidence of past human use or activity from the site, until such time as a licensed archaeologist has completed archaeological fieldwork on the site, submitted a report to the Minister stating that the site has no further cultural heritage value or interest, and the report has been filed in the Ontario Public Register of Archaeological Reports referred to in Section 65.1 of the Ontario Heritage Act.

PIF#: P058-2168-2022

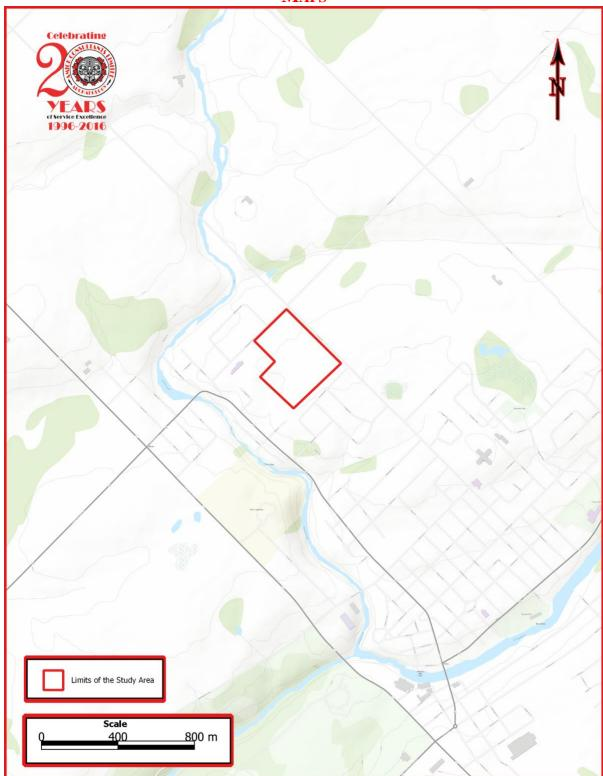
- c. Should previously undocumented archaeological resources be discovered, they may be a new archaeological site and therefore subject to Section 48 (1) of the Ontario Heritage Act. The proponent or person discovering the archaeological resources must cease alteration of the site immediately and engage a licensed archaeologist to carry out archaeological fieldwork, in compliance with sec. 48 (1) of the Ontario Heritage Act.
- d. The Cemeteries Act, R.S.O. 1990, c. C.4 and the Funeral, Burial and Cremation Services Act, 2002, S.O. 2002, c.33 (when proclaimed in force) require that any person discovering human remains must notify the police or coroner and the Registrar of Cemeteries at the Ministry of Consumer Services.
- e. Archaeological sites recommended for further archaeological fieldwork or protection remain subject to Section 48 (1) of the Ontario Heritage Act and may not be altered, or have artifacts removed from them, except by a person holding an archaeological licence.

PIF#: P058-2168-2022

WORKS CITED

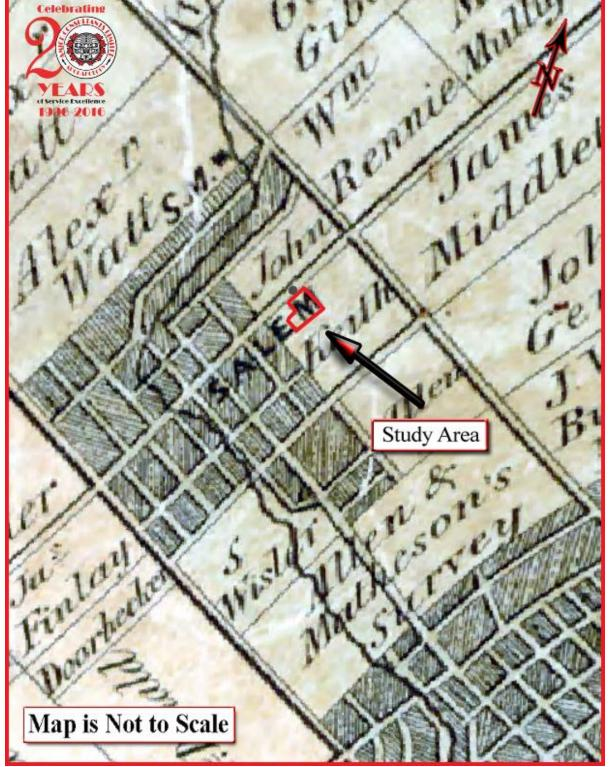
- Chapman, L.J. & D.F. Putnam. (1984). *The Physiography of Southern Ontario (Third Edition)*. Ontario Geological Survey, Special Report #2. Ontario Ministry of Natural Resources, Toronto.
- Esri (2019). "Topographic" [basemap]. Scale Not Given. "World Topographic Map." February 16, 2021. http://www.arcgis.com/home/item.html?id=30e5fe3149c34df1ba922e6f5bbf808f (February 16, 2021).
- Goel, Tarun (2013). Road Construction: History and Procedure. Bright Hub Engineering. Retrieved 24 May 2015 from URL: http://www.brighthubengineering.com/structural-engineering/59665-road-construction-history-and-procedure/
- Google Earth (Version 6.2.5200.0) [Software]. (2016). Available from http://www.google.com/earth/index.html.
- Ontario Heritage Act, RSO 1990a, Government of Ontario. (Queen's Printer, Toronto).
- Ontario Heritage Amendment Act, SO 2005, Government of Ontario. (Queen's Printer, Toronto).
- Ontario Ministry of Tourism and Culture (MTC). (2011). *Standards and Guidelines for Consultant Archaeologist*. (Programs and Services Branch: Culture Programs Unit, Toronto).
- Ontario Planning Act, RSO 1990b, Government of Ontario. (Queen's Printer, Toronto).
- Provincial Policy Statement (2020). Government of Ontario. (Queen's Printer, Toronto).
- Wright, J.V. (1972). *Ontario Prehistory: an Eleven-thousand-year Archaeological Outline*. Archaeological Survey of Canada. National Museum of Man, Ottawa.

MAPS

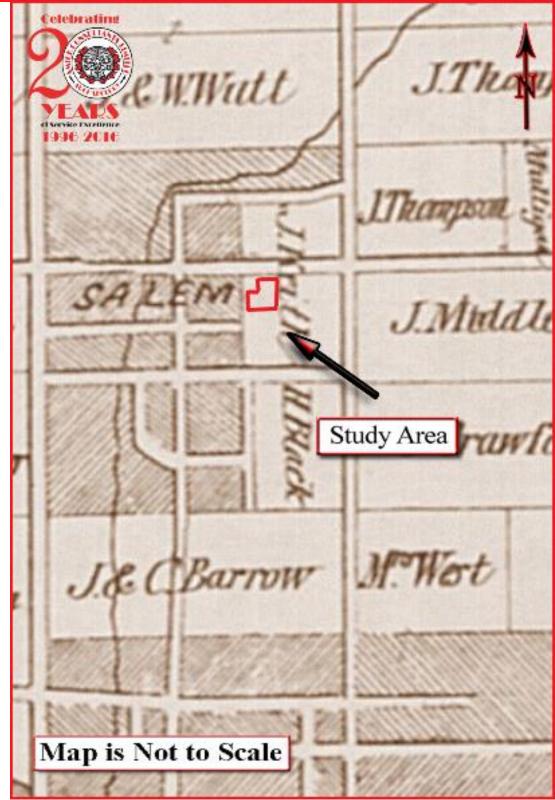


MAP 1 LOCATION OF THE STUDY AREA (ESRI 2019)

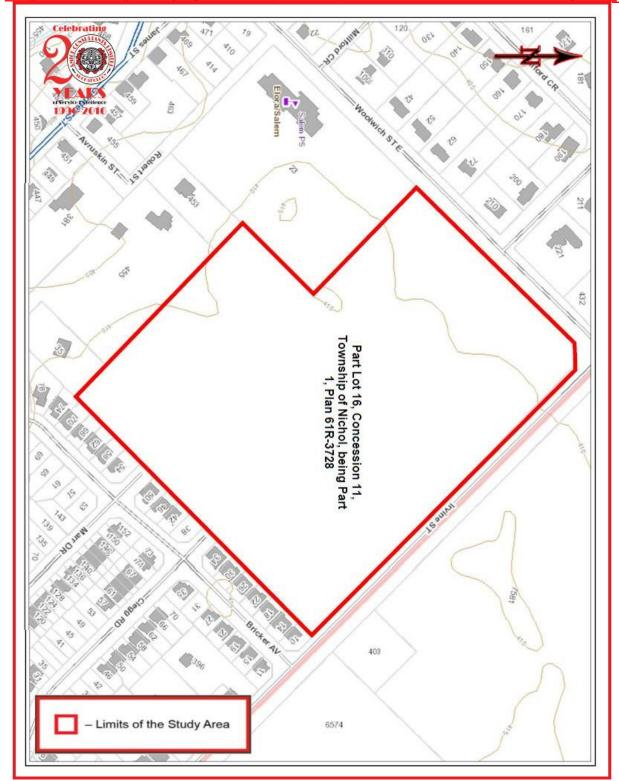




MAP 2 FACSIMILE SEGMENT OF HISTORICAL COUNTY MAP OF WELLINGTON COUNTY (LESLIE & WHEELOCK, 1861)



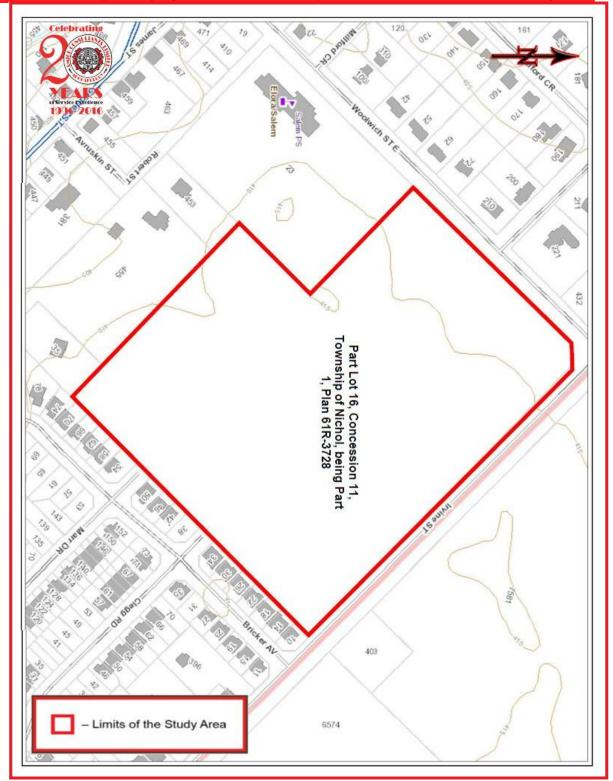
MAP 3 FACSIMILE SEGMENT OF THE ILLUSTRATED HISTORICAL ATLAS OF WATERLOO AND WELLINGTON COUNTIES (WALKER & MILES 1877)



MAP 4 SITE PLAN (CACHET DEVELOPMENT. 2021)



MAP 5 AERIAL PHOTO OF THE STUDY AREA (GOOGLE EARTH 2016)



MAP 6 DETAILED PLAN OF THE STUDY AREA AFTER [CACHET DEVELOPMENT. 2021]

IMAGES

